

CYCLICITY IN LATE HOLOCENE MONSOONAL CHANGES FROM THE WESTERN BAY OF BENGAL: FORAMINIFERAL APPROACH

SANJAY SINGH RANA* and RAJIV NIGAM

MICROPALEONTOLOGY LABORATORY, NATIONAL INSTITUTE OF OCEANOGRAPHY, DONA PAULA, GOA- 403004 (* For Correspondence: ranasan@gmail.com, nigam@nio.org)

ABSTRACT

Benthic foraminiferal characteristics, including abundance of total benthic foraminifera, angular asymmetrical benthic foraminifera, *Uvigerina* sp. and *Bulimina marginata*, have been studied in a piston core (exihibiting ~700 years record as per AMS dating) collected from the region off central east coast of India. Six prominent peaks have been noted in the down core variation in all of these parameters. Based on the already well established inverse relationship between angular asymmetrical benthic foraminifera and monsoon precipitation from the region off west coast of India, it is inferred that the six prominent episodes of variations as noted in the core, indicate changes in monsoon intensity in this region. Based on the spectral analysis, a periodicity of 200±50 years has also been inferred in the monsoonal changes.

Keywords: Angular asymmetrical benthic foraminifera, Paleomonsoon, Bay of Bengal, Holocene, cyclicity

INTRODUCTION

In view of its vital importance for the economy of many Asian countries including India, monsoon has always been a matter of concern. Recently, monsoon has become the focus of wider scientific community all over the world due to the apprehension that global warming may alter the pattern of monsoonal rainfall. It has necessitated the study of factors governing monsoon dynamics. Such studies have led to the development of several models for achieving predictive capability. At the same time it is also felt that we need monsoon rainfall records for longer time, much beyond the instrumental records. Such studies are clubbed under "Palaeomonsoon", a term coined more than two decades back.

Reconstructing the past short, and long term monsoon changes helps understand the factors that affect monsoons. Therefore, past monsoon records are generated from different parts of the world, using various types of techniques. Out of the available set of techniques, those based on characteristics of marine microorganisms, especially foraminifera, from the oceanic regions are very helpful to reconstruct past monsoon changes. Based on temporal changes in foraminiferal characteristics, both short and long term monsoonal changes have been generated from various parts of the Indian Ocean (Prell, 1984; Prell and Kutzbach, 1987; Nigam, 1988; Naidu and Malmgren, 1996; Gupta et al., 2003; Anand et al., 2008). These studies indicate a weakened southwest monsoon and intensified northeast monsoon during cold glacial periods. Such high-resolution monsoon records help plan the future course of action with regard to changing monsoon. Palaeomonsoon records have to be generated from different places in order to understand the regional monsoonal changes, if any. Here, we have generated a high-resolution palaeomonsoon record from the east coast of India, based on benthic foraminiferal characteristics.

Benthic foraminifera have been widely used to understand changing monsoon intensity from the Indian Ocean (Nigam, 1988; Gupta and Thomas, 2003). Application of benthic morphogroups for reconstructing the past monsoon changes from the region off central west coast of India has been proposed by Nigam *et al.*, (1992); Nigam and Khare, (1994b). Severin (1983) and Nigam et al. (1992) have discussed the reasons for preference to foraminiferal morphogroups in place of species, for palaeoclimatic studies. They suggested various shortcomings of application of species count for paleoclimatic studies, including the inconsistency in providing a single name to a species, variations in isotopic study results due to intraspecific variations (morpho-types) (Williams et al., 1988), different responses of same species in different geographic provinces (Bandy, 1960) and finally the amount of time required for species level identification. Severin (1983) reported changes in morphogroups with changing water depth. He attributed these changes to the sediment turbulence associated with the depth. Kaiho (1991) used the foraminiferal morphogroups to distinguish oxygenated and anoxic conditions. Nigam et al. (1992) effectively applied this technique to generate highresolution past monsoonal record from the region off central west coast of India.

A significant finding of these paleomonsoon studies is the presence of cyclicity of various orders, in monsoonal intensity (Nigam and Nair, 1989; Nigam *et al.*, 1995; Naidu and Malmgren, 1995; Tiwari *et al.*, 2005). However, all of these records are confined to the Arabian Sea. No such cyclic nature of monsoon changes has yet been inferred from the Bay of Bengal.

In this study, this well established relationship between angular asymmetrical foraminiferal morphogroups and monsoon is applied to study the past monsoon changes from the east coast of India. Additionally, an attempt has also been made to infer periodicity (if any) in the rainfall, as has been reported earlier from the west coast of India (Nigam *et al.*, 1995; Sarkar *et al.*, 2000) and other parts of the world (Lamy *et al.*, 2001).

STUDYAREA

The Bay of Bengal forms the shallower northeastern part of the Indian Ocean. Ganges, Brahmaputra, Irrawady, Mahanadi, Krishna and Godavari are among the major rivers, which drain their water along with the sediment load in to the Bay of Bengal. A few of these rivers are perennial, while others are fed by monsoonal rain. The Bay is characterized by the positive water balance due to excess precipitation and fresh water discharge through rivers, in comparison to evaporation (Venkateshwaran, 1956). The surface seawater salinity at the core site varies from 25.10 psu during summer season to 32.03 psu during spring season, whereas the surface seawater temperature varies from 26.77-29.17 °C. The water column profile of annual seawater salinity and temperature is shown in figure 1.

Krishna River, which drains into the Bay of Bengal, east of Vijaywada, is the river nearest to the sample location (latitude 15°22.88 N and longitude 80°45.205' E). In this area, the continental shelf is 21 km wide and the water depth at the shelf break is 70 m (Singh and Swamy, 2006). The Krishna River delta is typical of the wide deltas along the southeast coast of India (also known as the Coromandel Coast). The braided stream channels, broad floodplain, and extensive sandbars suggest that this part of the Krishna river flows through relatively flat terrain and carries substantial amounts of sediment, especially during the monsoon season. It carries a huge amount of sediments from Deccan traps (55%), metamorphic terrain, Precambrian sediments, and alluvium (Singh and Swamy, 2006).

A few of the characteristics of Krishna river are listed below (Singh and Swamy, 2006):

MATERIALS AND METHODOLOGY

The top 150 cm section of a piston core (SK 187/PC 21) collected from the western Bay of Bengal (Fig. 2) at a water

Mean annual discharge at Vijaywada	:	1730 m ³ /s
Maximum discharge at Vijaywada	:	33,180 m ³ /s
Suspended load at Vijaywada	:	141.1 million m ³ /s
Annual sediment discharge	:	10.56×109 kg/year
Annual sediment load	:	32,397×106 m3/year
Average annual discharge	:	67,675 mcum

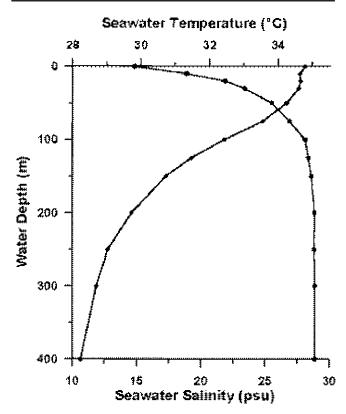


Fig. 1. Water column profile of seawater salinity and temperature at core site.

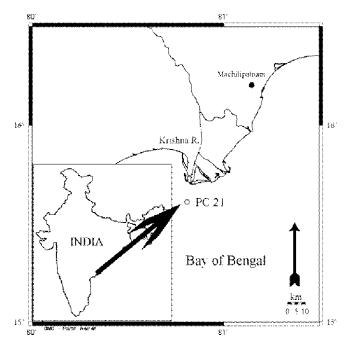


Fig. 2. Location map of the core.

depth of 483 m during 187th cruise of ORV *Sagar Kanya* under the Ministry of Earth Sciences funded project has been used for this study. The core was sub-sampled at 2 cm interval. Thus, the 150 cm section comprised of 75 samples.

The samples were processed by following standard procedure of soaking in distilled water and decanting to get rid of colloidal particles and subsequent treatment with sodium hexametaphosphate and hydrogen peroxide to disintegrate clay lumps and to dissolve organic matter, respectively. The sediments were then sieved over a 63 μ m sieve. A representative sample from >63 μ m fraction was taken after coning and quartering and a minimum of 300 benthic foraminiferal specimens were picked from each sample. From the total number of benthic foraminifera, the number of rectilinear forms were counted. Additionally, among the rectilinear benthic foraminifera, two species, namely *Uvigerina* sp. and *Bulimina marginata* were also counted separately.

Spectral analysis of these faunal abundance records was carried out using a Fortran 90 program 'Redfit 3.8' (Schulz and Mudelsee, 2002) to check the periodicity, if any, in the downcore foraminiferal parameters. In order to establish the chronology for the core, Accelerator Mass Spectrometer (AMS), radiocarbon dates of four sediment samples were obtained from Kiel University, while one additional ²¹⁰Pb dating was carried out for the core-top sample in Geochronology laboratory of National Institute of Oceanography, Goa.

RESULTS

The ²¹⁰Pb activity of 13.42 \pm 3.2 at the core-top (0-2 cm) indicates that it comprises Recent sediments. The details of AMS radiocarbon dates are given in the table 1. Four radiocarbon dates indicate that the core covers a time span of ~700 years. The sedimentation rate varied widely.

The downcore abundance of benthic foraminifera, angular asymmetrical benthic foraminifera, *Uvigerina* sp. and *Bulimina marginata* show large variations. In order to reduce the large insignificant fluctuations and to delineate major events, 3-point

Table 1: Details of Accelerator Mass Spectroscopic dates.

Sample Number	AMS Radiocarbon Date	Calibrated Age (Yr BP)
SK 187/PC 21; 0-2 cm	570 ±25 BP	16 ± 16
SK 187/PC 21; 34-36 cm	1015±35 BP	$529~\pm~36$
SK 187/PC 21; 74-78 cm	1050±25 BP	$563~\pm~36$
SK 187/PC 21; 126-128 cm	1155±35 BP	$642~\pm~36$

and 5-point running average has been calculated and plotted along with the original data. The Maximum abundance of benthic foraminifera (538/g sediment) is reported at 126 -128 cm while the lowest number of benthic foraminifera (12/g sediment) is reported at 10 - 12 cm. A total of six depth intervals (14 -16, 42 - 44, 56 - 58, 76 -78, 114 - 116 and 132 -134 cm) corresponding to 227, 536, 548, 566, 624 and 652 yr BP, have an increased abundance of benthic foraminifera. The peaks and lows in down-core benthic foraminiferal abundance curve also match with the changes in abundance of angular asymmetrical benthic foraminifera (AABF), as well as down-core variations in *Uvigerina sp.* and *Bulimina marginata* species abundance (Fig. 3). The AABF abundance varies from 4/g sediment to 153/g sediment with highest abundance reported at 78 - 80 cm and the lowest at 10 - 12 cm.

In the Power spectrum plots, abundance of total benthics (Fig. 4A) is showing periodicity of 250, 175 and 145 yr at 95%-Chi² while *Bulimina marginata* (Fig. 4B) shows periodicity of 250 and 175 years at 95%-Chi². In angular asymmetrical benthic foraminifera (Fig. 4C) periodicity of 350, 250, 175 and 145 years at 95%-Chi² was observed. For *Uvigerina* sp. (Fig. 4D), the periodicity of 250 at 95%-Chi² and of 175 years at 90%-Chi² are prominent.

DISCUSSION

Increased benthic foraminiferal abundance indicates favourable environment, which has to be seen in view of the vicinity of core location to the Krishna River. According to the Nigam and Nair (1989), rivers affect the bio-geo-chemical processes of the continental shelf regions adjacent to their mouth, creating a distinct microenvironment in the area. Though the core is located at a water depth of 483 m, the steepness of the slope makes the distance of the core from the coast, immaterial. Thus, the fluctuations in the abundance of benthic foraminifera can be attributed to the major changes in the form of sediment and fresh water influx. The change in the amount of sediment influx and the fresh water discharge in Indian peninsular rivers is caused by the changes in the intensity of the monsoon precipitation in the subcontinent. The peak in the abundance means that during those intervals the monsoon was low causing less change in salinity and minimum turbulence and thus more abundant benthic foraminifera.

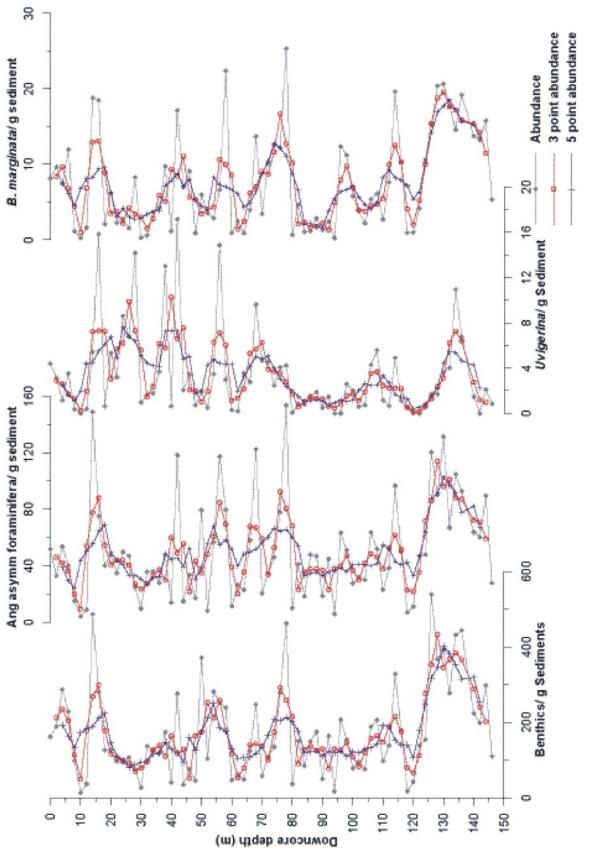
Angular asymmetrical benthic foraminifera are elongate bi- and triserial flattened forms with generally parallel margins in side view. From the earlier studies carried out along the west coast of India, the relationship between angular asymmetrical forms and monsoon has already been established (Nigam *et al.*, 1992; Nigam, 1993; Nigam and Khare, 1994a and b; Nigam *et al.*, 1995; Nigam and Khare, 1999). Abundance of angular asymmetrical foraminifera is inversely related with the intensity of monsoon. During intensified monsoons, rivers drain large amount of fresh water as well as sediment into the ocean causing low saline and increasingly turbid waters, especially near the river mouth. It has been observed that the angular asymmetrical forms are less abundant adjacent to the river mouth. Their turbulence-susceptible nature can be reasoned from the absence of angular asymmetrical foraminifera from turbid waters (Severin, 1983; Nigam *et al.*, 1992).

Uvigerina is mainly an infaunal genus with a free mode of life. It prefers muddy substrate. Its salinity preference ranges from 32-37 ‰ (Murray, 1991). In the study area, high salinity is reported during intermonsoon period, i.e. during reduced river discharge periods (Levitus, 1994). The lower salinity caused by increased fresh water influx as a result of heavier monsoon will adversely affect the abundance of Uvigerina sp. In the present study, peaks of Uvigerina sp. abundance thus indicate low monsoon intensity during such periods. Similarly, Bulimina is an infaunal genus with free mode of life, which prefers mud to fine sand as substrate. Its salinity preference also ranges from 32-37 ‰. Like the Uvigerina sp., the abundance of Bulimina marginata also gets affected by monsoon. Thus, the down core variation in the abundance of total benthic foraminifera, angular asymmetrical benthic foraminifera, Uvigerina, and Bulimina marginata shows past monsoonal changes from this region. It is inferred that there were six dry periods with significantly reduced precipitation.

Relation between abundance of this fauna and palaeomonsoon can be interpreted as periodicity in the precipitation in this region. In the downcore plots, along with major peaks, relatively smaller peaks can also be observed. In order to find cyclicity, if any, in the past monsoon events, spectral analysis was carried out. In the downcore abundance of total benthic foraminifera, angular asymmetrical foraminifera, Bulimina marginata and Uvigerina sp., cyclicity of 200 ± 50 years is most pronounced, indicating that at every ~200 yr, low precipitation is affecting the abundance of this fauna. Previously, Hong et al. (2001) have reported a periodicity ranging from 70 to 1061 years in the peat ä¹³C time series for humidity or precipitation based on C3 plants which were very similar to the atmospheric ?14 C-derived periodicities of solar variability (Stuiver et al., 1991). Similarly, a series of periodicities in climatic events have been deciphered based on variety of data. From the Indian Ocean, especially from the Arabian Sea, efforts have previously been made to relate monsoonal changes to periodic changes in solar activities through different palaeoclimatic proxies (Nigam et al., 1995; Sirocko et al., 1993, 1996; von Rad et al., 1999; Sarkar et al., 2000; Neff et al., 2001; Agnihotri et al., 2002; Agnihotri and Dutta, 2003; Fleitmann et al., 2003). Nigam et al. (1995) have identified a cyclicity of 77 years, which was suggested to be the result of solar Gleissberg cycle. Similarly, Naidu and Malmgren (1995) reported a cyclicity of 2,200 years. The cause for the 200±50 year cyclicity reported in this study can also be attributed to be the changes in solar intensity as reported by Tiwari et al. (2005). However, the present study is the first report from the Bay of Bengal region, indicating possibility of regional nature of the cycle.

CONCLUSIONS

Temporal changes in abundance of total benthic foraminifera, angular asymmetrical benthic foraminifera, *Uvigerina* sp. and *Bulimina marginata* indicate six prominent events (652, 624, 566, 548, 536 and 227 yr BP) of dry periods in the central East Coast of India during the last ~700 years. The spectral analysis of abundance curves shows periodicity of





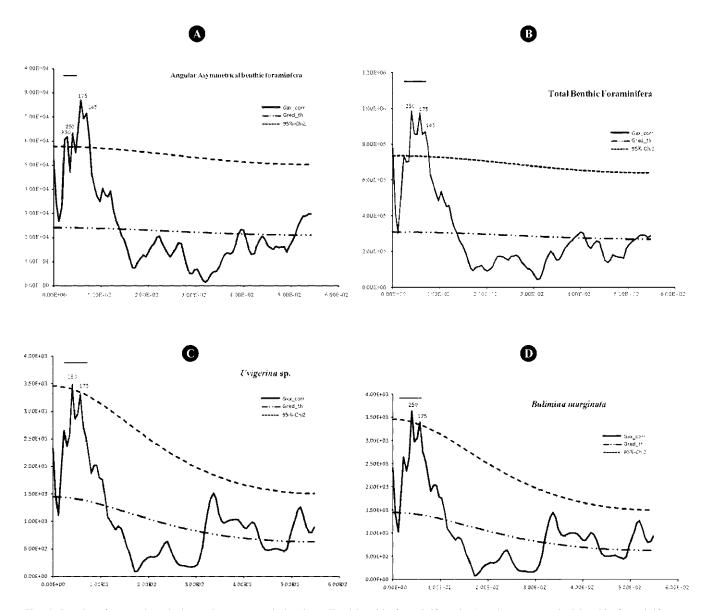


Fig. 4. Results of spectral analysis on downcore variation in a: Total benthic foraminifera, b: Angular asymmetrical benthic foraminifera, c: Uvigerina sp. and d: Bulimina marginata

200±50 years indicating the effect of solar variability on the monsoonal changes in this region.

ACKNOWLEDGMENTS

We are thankful to the Director, NIO for his kind permission to publish this work. The financial supports from the Ministry of Earth Sciences (formerly Department of Ocean Development vide project no. GAP 1307 (sanctioned to RN) and Council of Scientific and Industrial Research (JRF/SRF to SSR) are highly acknowledged. We are thankful to Dr. R. Saraswat for reviewing and suggesting many improvements in the manuscript. Radiocarbon dates are provided by AMS facility of Kiel University, Germany. We also thank Dr. V. Ramaswamy for leading the cruise under which the sediment core was collected. This is NIO contribution number 4656.

REFERENCES

Agnihotri, R. and Dutta, K. 2003. Centennial scale variations in monsoonal rainfall (Indian, east equatorial and Chinese monsoons): Manifestations of solar variability. *Current Science*, 85: 459-463.

- Agnihotri, R., Dutta, K., Bhushan, R. and Somayajulu, B.L.K. 2002. Evidence for solar forcing on the Indian monsoon during the last millennium. *Earth and Planetary Sciences Letters*, **198**: 521-527.
- Anand, P., Kroon, D., Singh, A.D., Ganeshram, R.S., Ganssen, G. and Elderfield, H. 2008. Coupled sea surface temperature-seawater ä¹⁸O reconstructions in the Arabian Sea at the millennial scale for the last 35 ka, *Paleoceanography*, 23: PA4207.
- Bandy, O.L. 1960. General correlation of foraminiferal structure with environment. XXI International Geological Congress, Copenhagen. 22: 7-19.
- Fleitmann, D., Burns, S.J., Mudelsee, M., Neff, U., Kramers, J., Mangini, A. and Matter, A. 2003. Holocene forcing of the Indian monsoon recorded in Stalagmite from southern Oman. *Science*, 300: 1737-1739.
- Gupta, A.K., Anderson, D.M. and Overpeck, J.T. 2003. Abrupt changes in the Asian southwest monsoon during the Holocene and their links to the North Atlantic Ocean. *Nature*, 421: 354-357.
- Gupta, A.K. and Thomas, E. 2003. Initiation of Northern Hemisphere glaciation and strengthening of the northeast Indian monsoon: Ocean Drilling Program Site 758, eastern equatorial Indian Ocean. *Geology*, 31: 47-50.
- Hong, Y.T., Wang, Z.G., Jiang, H.B., Lin, Q.H., Hong, B., Zhu, Y.X., Wang, Y., Xu, L.S., Leng, X.T. and Li, H.D. 2001. A 6000-

year record of changes in drought and precipitation in northeastern China based on a ä¹³C time series from peat cellulose. *Earth and Planetary Science Letters*, **185**: 111-119.

- Kaiho, K. 1991. Global changes of Paleogene aerobic/ anaerobic benthic foraminifera and deep sea circulation. *Palaeogeography Palaeoclimatology Palaeoecology* 83: 65-85.
- Lamy, F., Hebblin, D., Rohl, U., Wefer, G. 2001. Holocene rainfall variability in southern Chile: a marine record of latitudinal shifts of the Southern Westerlies. *Earth and Planetary Science Letters*, **185**: 369-382.
- Levitus climatology (1994) {http://kadamba.nio.org/fbin/ climate_server).
- **Murray, J.W.** 1991. *Ecology and paleoecology of Benthic foraminifera*. John Wiley, New York and Longman Scientific and Technical, Harlow, U.K., 397p.
- Naidu, P.D. and Malmgren, B.A., 1995. A 2,200 years periodicity in the Asian Monsoon system. *Geophysical Research Letters*, 22: 2361-2364.
- Naidu, P.D. and Malmgren, B.A., 1996. A high-resolution record of late Quaternary upwelling along the Oman Margin, Arabian Sea based on planktonic foraminifera. *Paleoceanography*, **11**: 129-140.
- Neff, U., Burns, S.J., Mudelsee, M., Mangini, A. and Matter, A. 2001. Strong coherence between solar variability and the monsoon in Oman between 9 and 6 kyrs ago. *Nature*, **411**: 290-293.
- Nigam, R. 1988. Fluctuating monsoonal precipitation as revealed by foraminiferal variations in a core from shelf regime off Karwar (India). *Current Science*, **57**: 490-491.
- Nigam, R. 1993. Foraminifera and changing pattern of monsoon rainfall. *Current Science*, 64: 935-937.
- Nigam, R. and Khare, N. 1994a. Signals of the changes in monsoonal precipitation at around 2,000 years BP in a sediment core off central west coast of India. *Current Science*, **66**: 226-228.
- Nigam, R. and Khare, N. 1994b. Effect of river discharge on the morphology of benthic foraminiferal test. *Journal of Geological Society of India*, 43: 457-463.
- Nigam, R. and Khare, N. 1999. Spatial and temporal distribution of foraminifera in sediments off the central west coast of India and use of their test morphologies for the reconstruction of paleomonsoonal precipitation. *Micropaleontology*, 45(3): 285-303.
- Nigam, R. and Nair, R.R. 1989. Cyclicity in monsoon. Bulletin of Science 5: 42-44.
- Nigam, R., Khare, N. and Borole, D.V. 1992. Can benthic foraminiferal morpho-groups be used as indicators of palaeomonsoonal precipitation? *Estuarine Coastal and Shelf Science*, **34**: 533-542.

- Nigam, R., Khare, N. and Nair, R.R. 1995. Foraminiferal evidences for 77-year cycles of droughts in India and its possible modulation by the Gleissberg solar cycle. *Journal of Coastal Research*, **11**: 1099-1107.
- Prell, W.L. and Kutzbach, J.E. 1987. Monsoon variability over the past 150,000 years, *Journal of Geophysical Research* 92: 8411– 8425.
- Prell, W.L. 1984. Monsoonal climate of the Arabian Sea during the Late Quaternary: A response to changing solar radiation. In: *Milankovitch and climate: Understanding the response to astronomical forcing.* eds. by: Berger, A.; Imbrie, J.; Hays, J.; Kukla, G; Saltzman, B. NATO ASI Ser. C: Math. Phys. Sci.; 126: 349-366.
- Sarkar, A., Ramesh, R., Somayajulu, B.L.K., Agnihotri, R., Jull, A.J.T., Burr, G.S. 2000. High resolution Holocene monsoon record from the eastern Arabian Sea. *Earth and Planetary Science Letters*, 177: 209-218.
- Schulz, M. and Mudelsee, M. 2002. REDFIT: estimating red-noise spectra directly from unevenly spaced paleoclimatic time series. *Computer and Geosciences*, 28: 421-426.
- Severin, K.P. 1983. Test morphology of benthic foraminifera as a discriminator of biofacies. *Marine Micropalaeontology*. 8: 65-76.
- Singh, I.B. and Swamy, A.S.R. 2006. Delta Sedimentation-East coast of India. Technology Publications, Dehradun. 392p.
- Sirocko, F., Sarnthein, M., Erlenkeuser, H., Lange, H., Arnold, M., and Duplessy, J.C. 1993. Century-scale events in monsoonal climate over the past 24,000 years. *Nature*, 364: 322-324.
- Sirocko, F., Garbe-Schonberg, D., McIntyre, A. and Molfino, B. 1996. Teleconnections between the subtropical monsoons and highlatitude climates during the last deglaciation. *Science*, 272: 526-529.
- Stuiver, M., Braziunas, T.F., Becker, B. and Kromer, B. 1991. Climatic, solar, oceanic, and geomagnetic influences on late glacial and Holocene atmospheric 14C/12C change. *Quaternary Research*, 35: 1-24.
- Tiwari, M., Ramesh, R., Somayajulu, B.L.K., Jull, A.J.T. and Burr, G.S. 2005. Solar control of southwest monsoon on centennial timescales. *Current Science*, 89(9): 1583-1588.
- Venkateshwaran, S.V. 1956. Evaporation from the Indian Ocean. Indian Journal of Meteorology and Geophysics, 7: 265-284.
- von Rad, U., Schaaf, M., Michels, K.H., Schulz, H., Berger, W.H. and Sirocko, F. 1999. A 5000-yr record of climate change in varved sediments from the oxygen minimum zone off Pakistan, northeastern Arabian Sea. *Quaternary Research*, 51: 39-53.
- Williams, D.F., Ehrlich, S., Pero, H.J., Williams, N.H. and Gary, A.C. 1988. Shape and Isotopic differences between conspecific foraminiferal morpho-types and resolution of palaeoceanographic events. *Palaeogeography Palaeoclimatology Palaeoecology*, 64: 153-162.

Manuscript Accepted May 2009